## **Existing Site Photos**








VIEW LOOKING NORTH OVER CAR PARK




VIEW OF EAST FACADE LOOKING OVER THE RIVER STOUR



INTERIOR VIEW OF GROUND FLOOR




INTERIOR VIEW OF EXISTING FLOUR MILL BUILDING



KEY PLAN (NTS)

## **Summary of Site History**



1901



1086 A succession of mills have been on this same site since at least as far back as the Domesday Book in 1086.

1768 when first known map depiction of Mill

**1804** When Mill was sold at auction

**1890** Pledge took ownership of the Mill

1901 Pledge built a flour mill and warehouse on site behind old mill buildings

**1972** Closes as a working mill

1974 Catastrophic fire devastates part of the building

1980s Transformed into Ashford's first nightclub

**1990** The club closes.

**1990** Kingfisher Leisure take on the premises and reopen a pub and club

**2001** After a decade of use the club closes

2002 Luminar Leisure purchase the club and launches Liquid nightclub in 2002

2007 The club was renovated and re-branded as Liquid and Envy

Ashford School bought the freehold to the building but Liquid and Envy continued to operate from the site

2014 Liquid and Envy cease trading in september



## Detailed Heritage Analysis of the site

Heritage analysis produced in conjunction with ICENI heritage consultants

This page illustrates the progression of development on the site from 1901 - 1938 with historic images as reference.

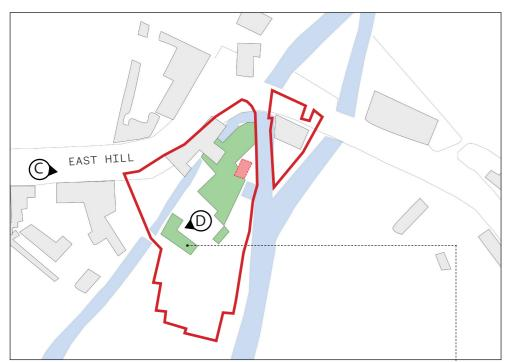


DIAGRAM OF **1906** OS MAP Large amount of development with main Mill, warehouse & outbuildings constructed.



**1901**Construction of Flour Mill with prominent tower.
Image from circa 1901

Demolished prior to OS map date

Constructed

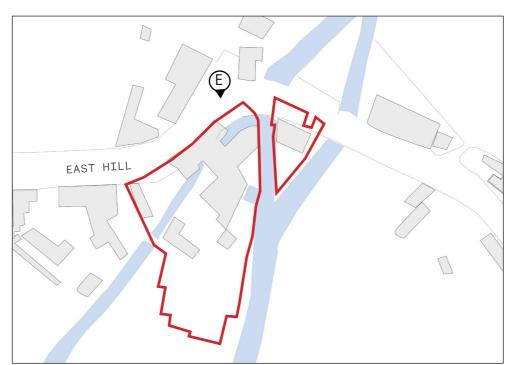


DIAGRAM OF 1938 OS MAP



1906
Out buildings constructed.
Image from 1978 when derelict.



1929
Earliest photo of the Flour Mill showing the site at its maximum development to date.



1929



194



1941